Moffett Park Specific Plan

Plan Update + Preliminary Land Use Concepts

July 2020

SELECTED SLIDES FROM PRESENTATION

1 City Council Study Session – August 10, 2020

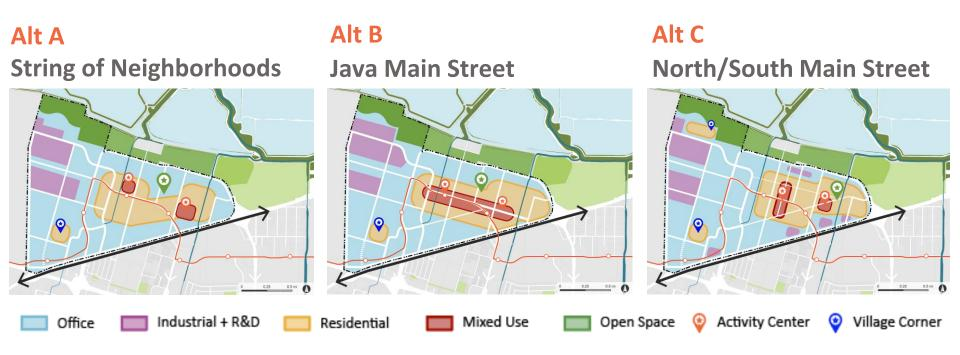
Moffett Park Specific Plan

ATTACHMENT 1 Page 2 of 7

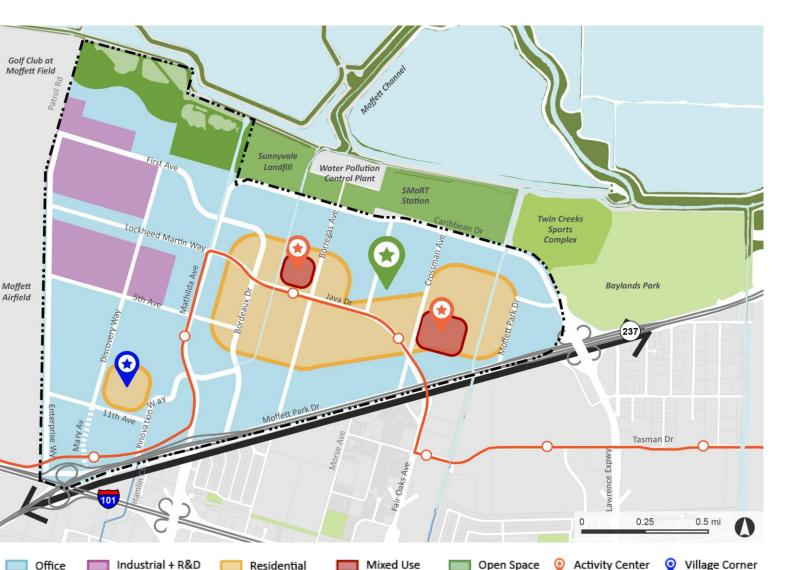
Meeting Objectives

- Update on MPSP Process + Community Engagement
- Review Draft Vision
 Statement + Guiding
 Principles
- Discuss Preliminary Land Use
 / Urban Design Concepts

Land Use Concepts



Alt A String of Neighborhoods



4

ATTACHMENT 1

Page 4 of 7

ALT B Java Main Street



Lockheed Martin Way



Fair Oaks Au

Mixed Use

Residential

ALT C North/South Main Street

6 City Council Study Session – August 10, 2020

Industrial + R&D

Office

Golf Club at Moffett Field

Tasman Dr

0.25

Θ

0.5 mi

Village Corner

Expv

Activity Center

Open Space

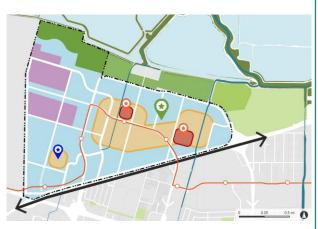
 \odot

ATTACHMENT 1

Page 6 of 7

Land Use + Urban Design Concepts

Alt A String of Neighborhoods



💳 Office 📰 Industrial + R&D 🥅 Residential 🔤 Mixed Use 📰 Open Space 🍳 Activity Center 🍳 Village Corn

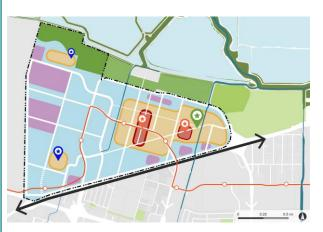
Alt B Java Main Street

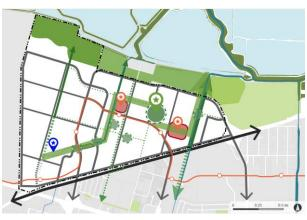
Alt C

North/South Main Street

ATTACHMENT 1

Page 7 of 7





💡 🌞 Destination Open Space/Park 🛛 \leftrightarrow Riparian Corridor 🛛 🚥 Pathways 🔶 Green Corridor 💷 Extension (propose

