

2720716

100x 6595 PAGE 430

27,20716 and 6595 tag 430 filed for record

om 10 v EASEMENT DEED T. Half unwale Carz. (Slope Easement)

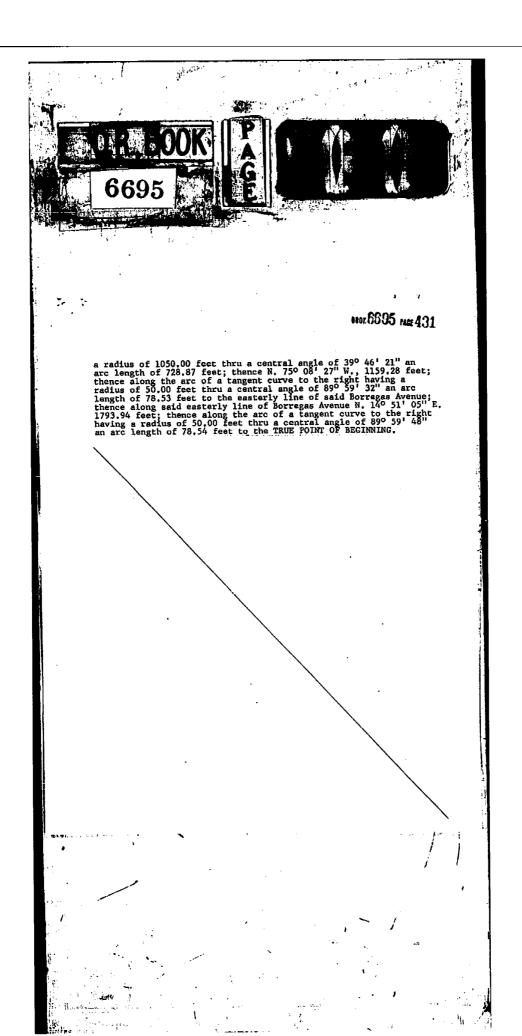
OCT 9 12 33 PM 1964

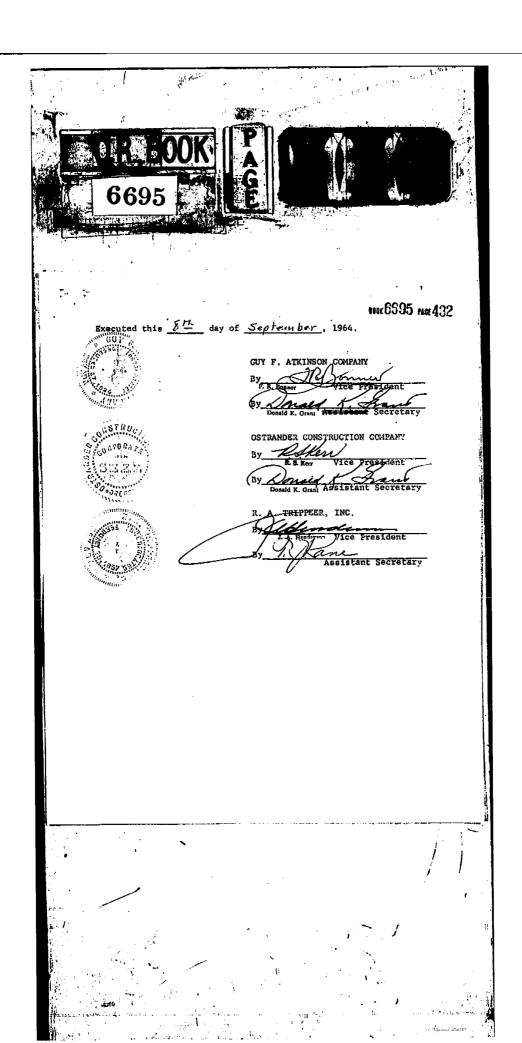
GUY P. ATKINSON COMPANY, a Nevada Corporation, OFFICIAL RECORDS CONTAMBER CONSTRUCTION COMPANY, an Oregon Corporation, with R. A. TRIPPEER, INC., a Nevada Corporation, econote

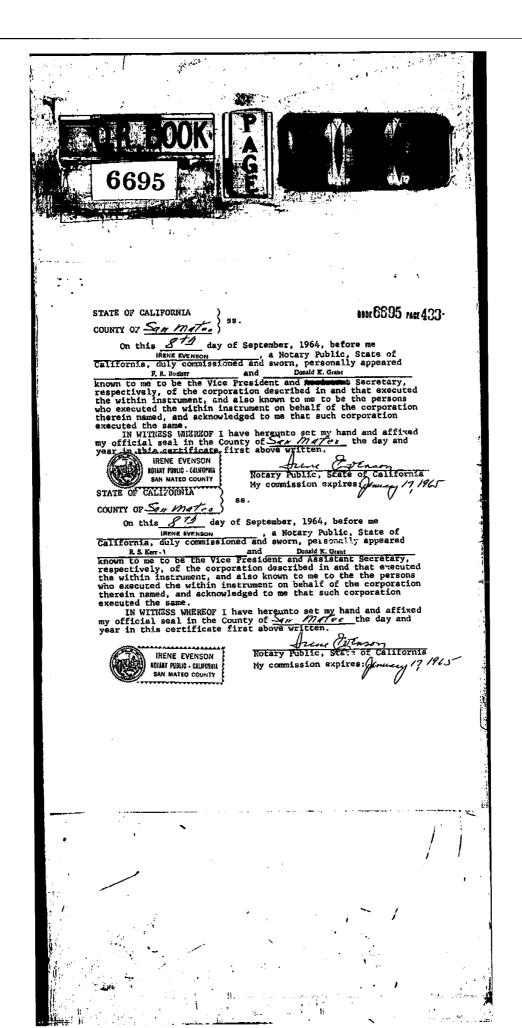
hereby GNANT to the CITY OF SUNNYVALE, a Municipal Corporation of the State of California, a SLOPE RASEMENT in, over, across and upon the following described real property situate in the City of Sunnyvale, County of Santa Clara, Atoto of California, to wit:

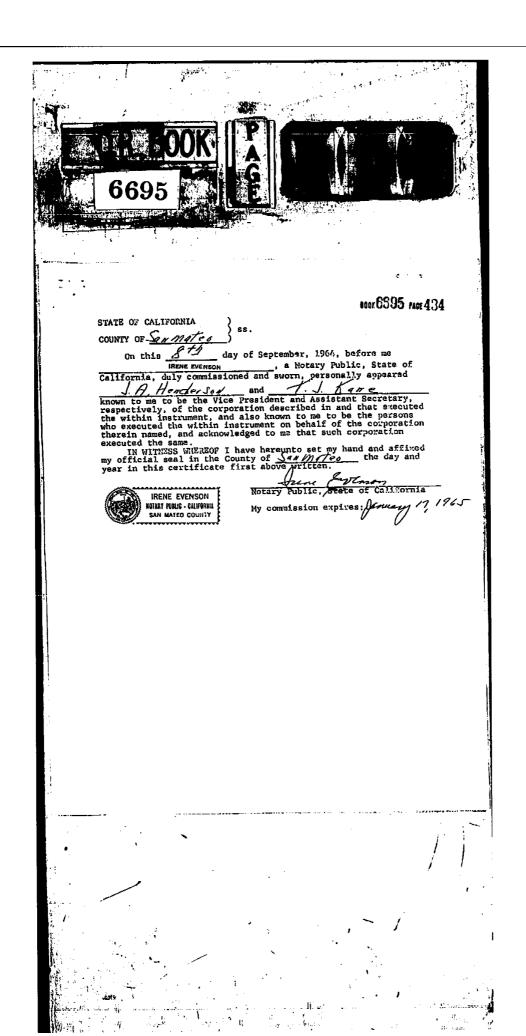
Being a strip of land 18.00 feet in width, contiguous to and southerly of the southerly line of Caribbean Drive (100.00 feet wide), contiguous to and westerly of the westerly line of Crossman Road (90.00 feet wide), contiguous to and northerly of the mortherly line of Java Drive (100.00 feet wide), contiguous to and easterly of the easterly line of Borregas Avenue (65.00 feet wide), the northerly, easterly, southerly and westerly line of which is being more particularly described as follows:


BEGINNING at the intersection of the center line of Borregas
Avenue with the center line of Caribbean Drive; thence from said
point of beginning easterly along said center line of Caribbean
Drive S. 750 09' 07' E., 82.99 feet; thence leaving said center
line of Caribbean Drive at right angles thereto S. 140 50' 53" W.,
50.00 feet to the true point of beginning for the hereinafter
describbed line, said point being on the southerly line of said
Caribbean Drive; thence from said true point of beginning along the
said southerly line of Caribbean Drive S. 750 09' 07" E., 673.67
feet; thence along the arc of a tangent curve to the left having a
radius of 1250.00 feet thru a central angle of 180 33' 03" an arc
length of 404.72 feet to a point of reverse curvature; thence along
the arc of a curve to the right having a radius of 1150.00 feet
thru a central angle of 180 12' 13" an arc length of 365.37 feet;
thence S. 750 29' 57" E., 651.57 feet; thence along the arc of a
tangent curve to the right having a radius of 50.00 feet thru a
central angle of 900 21' 59" an arc length of 78.86 feat to the
westerly line of said Crossman Road; thence southwesterly along
said westerly line of Crossman Road; thence southwesterly along
said westerly line of Crossman Road; thence southwesterly along
said westerly line of Crossman Road; thence southwesterly along
said westerly line of Crossman Road; thence southwesterly along
said westerly line of Crossman Road; thence acong the arc
of a tangent curve to the right having a radius of 109.00 feet thru
a central anglè of 190 18' 32" an arc length of 36.73 feet to a
point of compound curvature; thence along the arc of a curve to
the right having a radius of 29.00 feet thru a central angle of
830 11' 35" an arc length of 42.11 feet to a point of compound
curvature; thence along the arc of a curve to the right having a
radius of 289.00 feet thru a central angle of 140 15' 45" an arc
length of 71.94 feet; thence N. 390 22' 06" W., 36.62 feet; thence
S. 540 37' 59" W., 7.06 feet; thence N. 350











PRINTER OF ACCEPTANCE

THIS IS TO CERTIFY that the interest in real property conveyed by the Deed or Grant, dated September 8, 1964


GUY F. ATKINSON COMPANY, a Nevada Corporation.

OSTRANDER CONSTRUCTION COMPANY, an Oregon Corporation, a
R. A. TRIPPEER, INC., a Nevada Corporation.

to the City of Sunnyvale, a municipal corporation, is hereby accepted by order of the undersigned officer or agent on behalf of the City Council of the City of Sunnyvale pursuant to authority conferred by Resolution No. 2256 of the City Council, adopted on January 29, 1957, and the Grances consents to recordation thereof by its duly authorized officer.

DATED: September 30, 1964

CITY OF SUNNYVALE



600x6695 PAGE 436

RESOLUTION NO. 2256

RESOLUTION AUTHORIZING THE DIRECTOR OF FINANCE ON BEHALF OF THE CITY OF SUMMYVALE TO ACCEPT ALL DEEDS AND GRANTS CONVEXING ANY INTEREST IN OR EASEMENT UPON REAL ESTATE TO THE CITY OF SUNNYVALE, AND TO CONSENT TO THEIR RECORDATION

WHEREAS, Sec. 27281 of the Government Code of the State of California provides that deeds or grants conveying any interest in or easement upon real estate to a political corporation or governmental agency for public purposes shall not be acceptable for recordation without the consent of the grantee evidenced by the resolution of acceptance attached to said deed or grant deed; and

WHEREAS, said section further provides that an officer or agent of a municipal corporation may, by resolution, be authorized to consent to such deeds or grants;

NOW, THEREFORE, the Council of the City of Sunnyvale does resolve as follows:

- 1. That the Director of Finance be and he hereby is authorized and directed to accept, for and on behalf of the City of Sunnyvale, all deeds and grants conveying any interest in or easement upon real estate to the City of Sunnyvale, and to consent to their recordation.
- That the City Clerk certify to the adoption of this resolution and that a copy thereof be attached to each such deed or grant presented for recordation.

The above and foregoing resolution was duly and regularly introduced and passed by the Council of the City of Sunnyvale at a regular meeting held on Tuesday, the 19th day of January, 1957, by the following called vote:

AYES: Councilmen: Boomer, Gilmore, Johnson, Jones and Ryan

NOES: Councilmen: None

ABSENT: Councilmen: Theller and Stout

APPROVED:

/s/ R. B. Gilmore
Mayor Pro Tem

/8/ Eugenia J. Brown Acting City Clerk

1, PERRY SCOTT, City Clerk of the City of Sunnyvale, do hereby certify that the above is a true and correct copy of Resolution No. 2256, adopted by the Council of the City of Sunnyvale on January 29, 1957.

DATED: 39-1969

PERRY SCOTT, City Cleri

Chaspeele.